

UNIVERSITY OF CAMBRIDGE INTERNATIONAL EXAMINATIONS General Certificate of Education Advanced Subsidiary Level and Advanced Level

GEOGRAPHY

Paper 2 Advanced Physical Options INSERT

9696/23 October/November 2011

1 hour 30 minutes

READ THESE INSTRUCTIONS FIRST

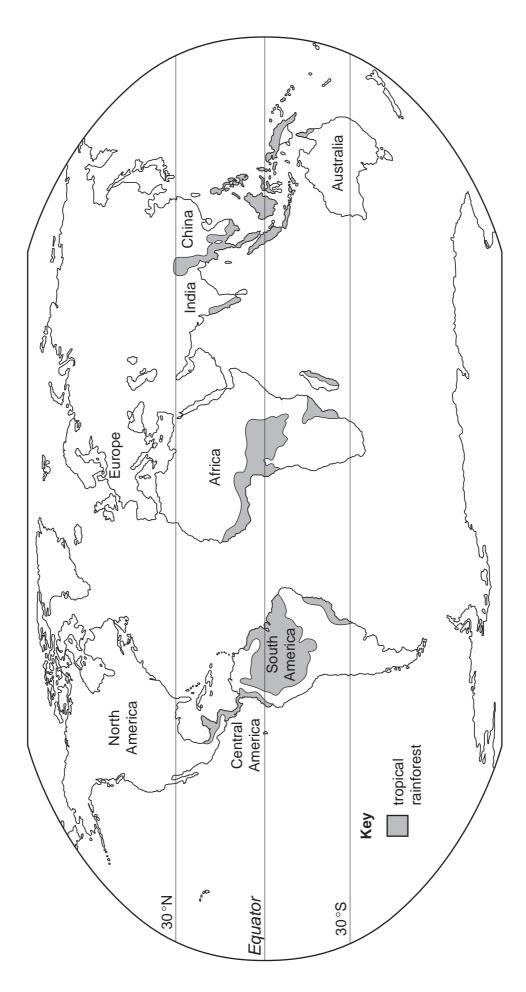
This Insert contains all the Figures and the Table referred to in the questions.

This document consists of 4 printed pages.



Fig. 1 for Question 1

Main areas of tropical rainforest

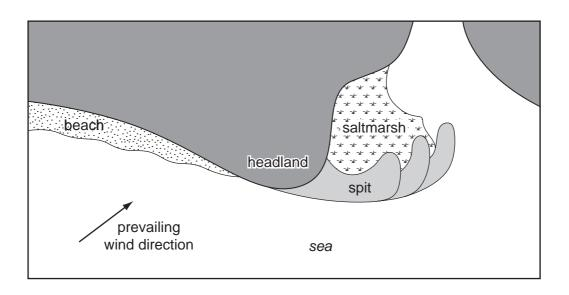


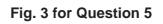
PMT

PMT

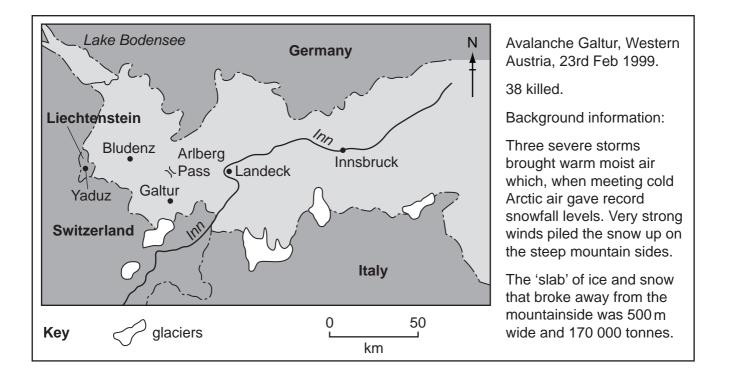
Fig. 2 for Question 3

Some coastal landforms





Some causes of the Galtur Avalanche in 1999



PMT

Table 1 for Question 7

Main locations of deserts and some examples

Locations	Examples
Subtropical	Sahara, Sind, Kalahari, Great Australian
Continental	Gobi, Takla Makan Desert
Rainshadow	Deserts to lee of Sierra Nevada, Cascades, and Andes
Coastal	Coastal Peru and southwestern Africa

Permission to reproduce items where third-party owned material protected by copyright is included has been sought and cleared where possible. Every reasonable effort has been made by the publisher (UCLES) to trace copyright holders, but if any items requiring clearance have unwittingly been included, the publisher will be pleased to make amends at the earliest possible opportunity.

University of Cambridge International Examinations is part of he Cambridge Assessment Group. Cambridge Assessment is the brand name of University of Cambridge Local Examinations Syndicate (UCLES), which is itself a department of the University of Cambridge.